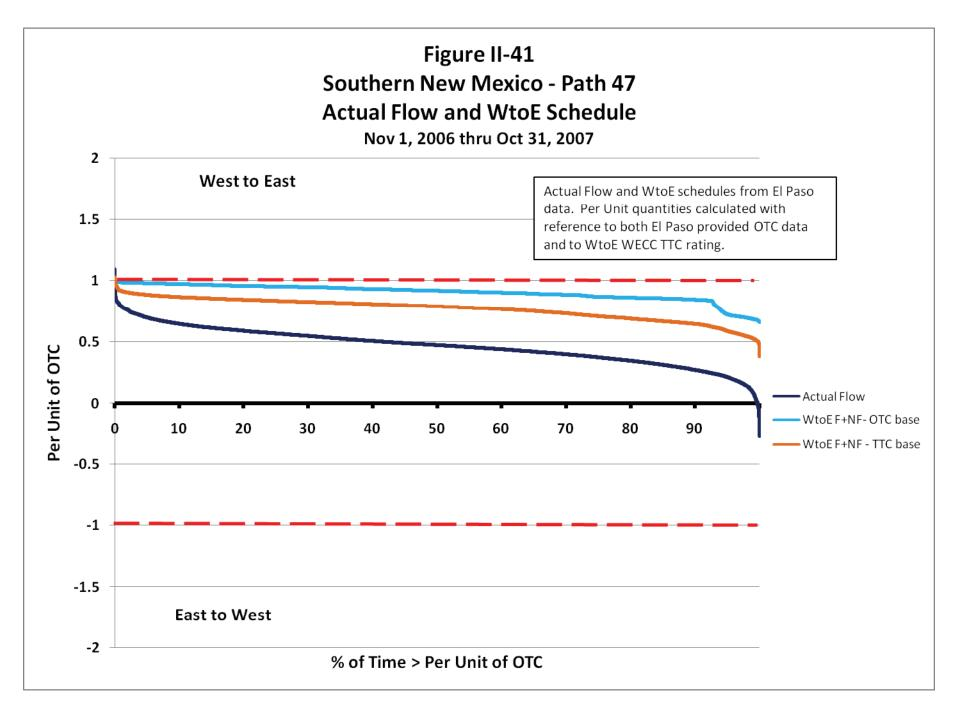
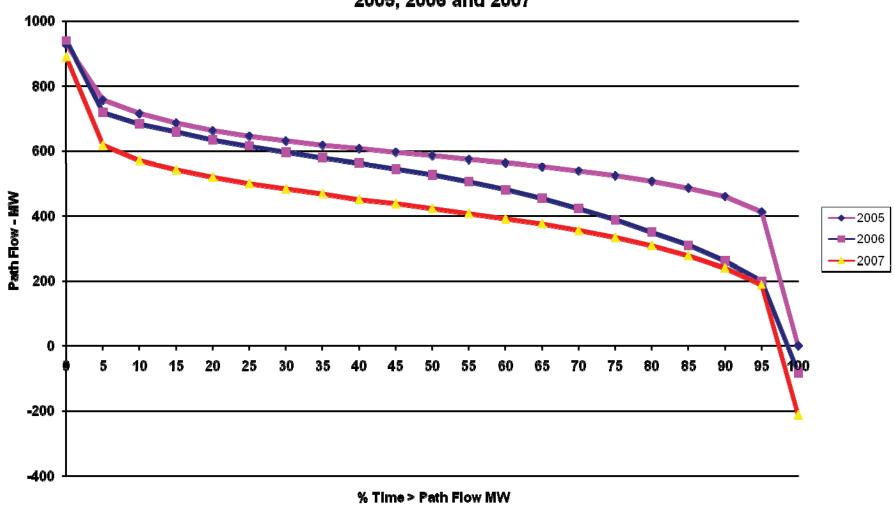


Final - 06Apr2009 Page 94 of 177

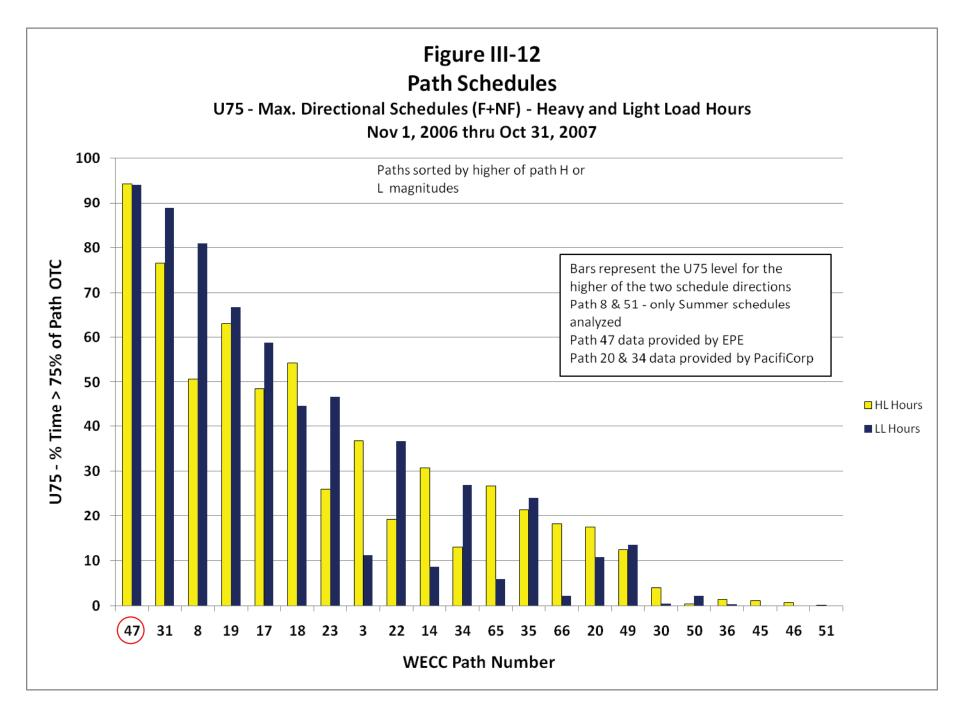


Final - 06Apr2009 Page 95 of 177

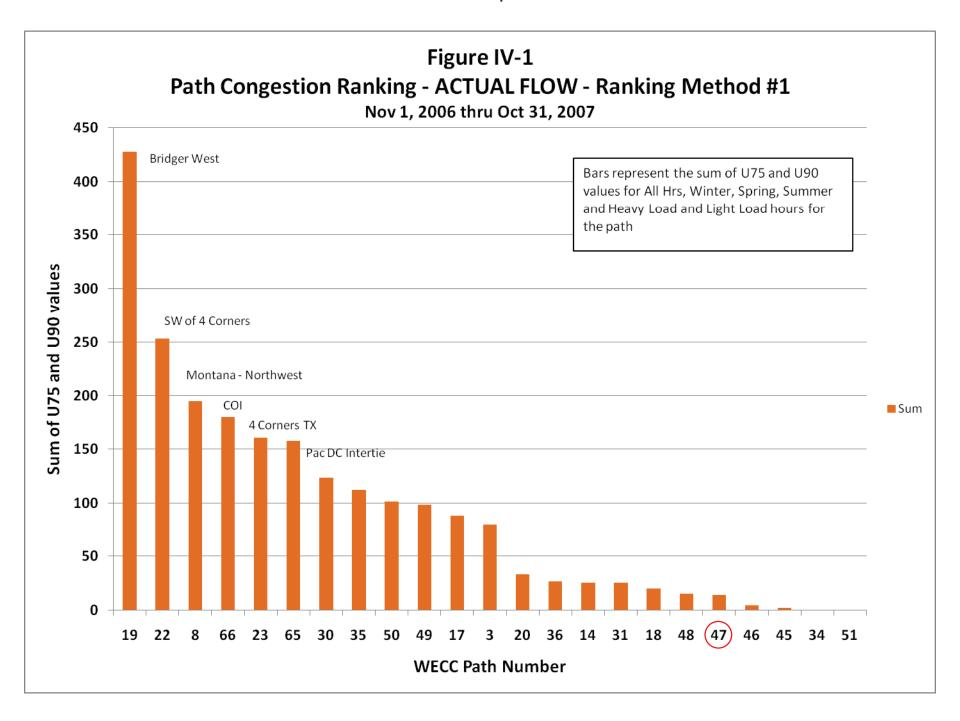
Figure II-42 Southern New Mexico - Path 47 Actual Path Flow 2005, 2006 and 2007



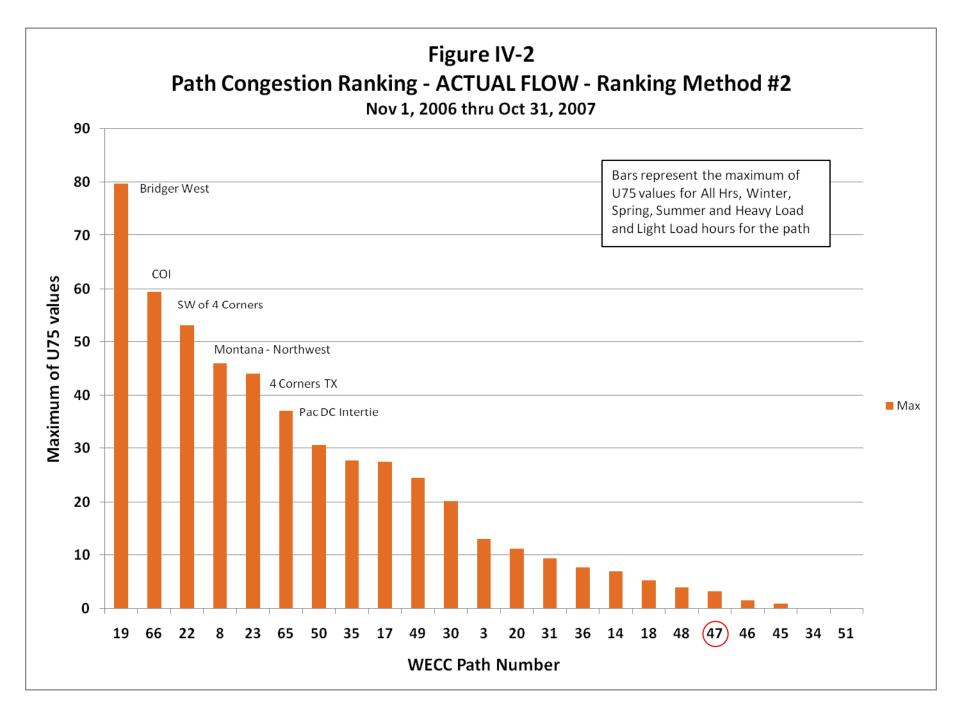
Final - 06Apr2009 Page 96 of 177



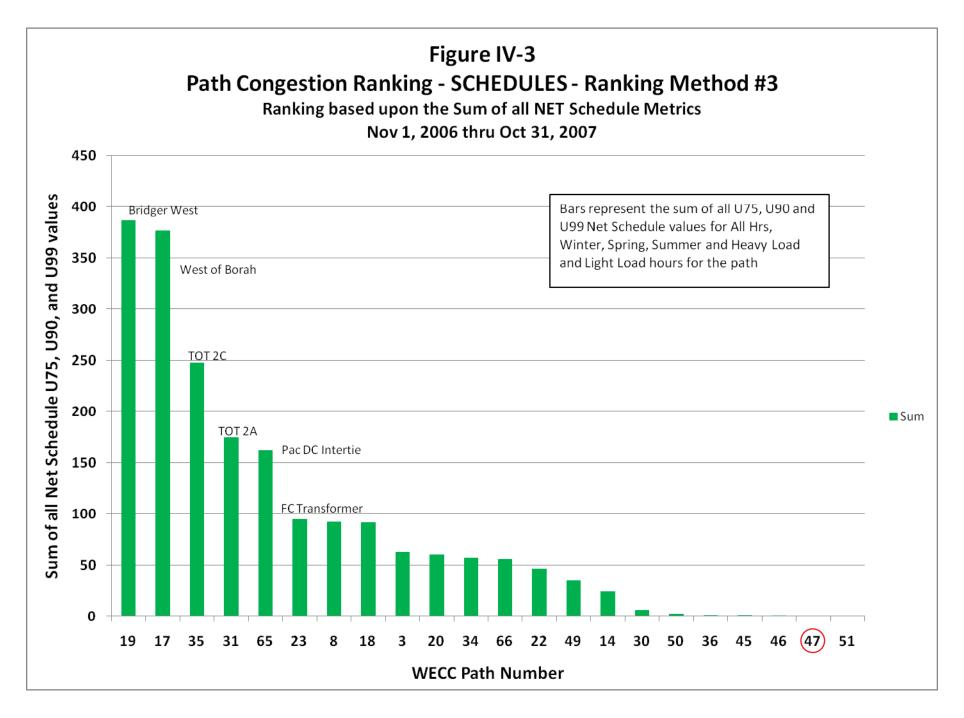
Final - 06Apr2009 Page 167 of 177



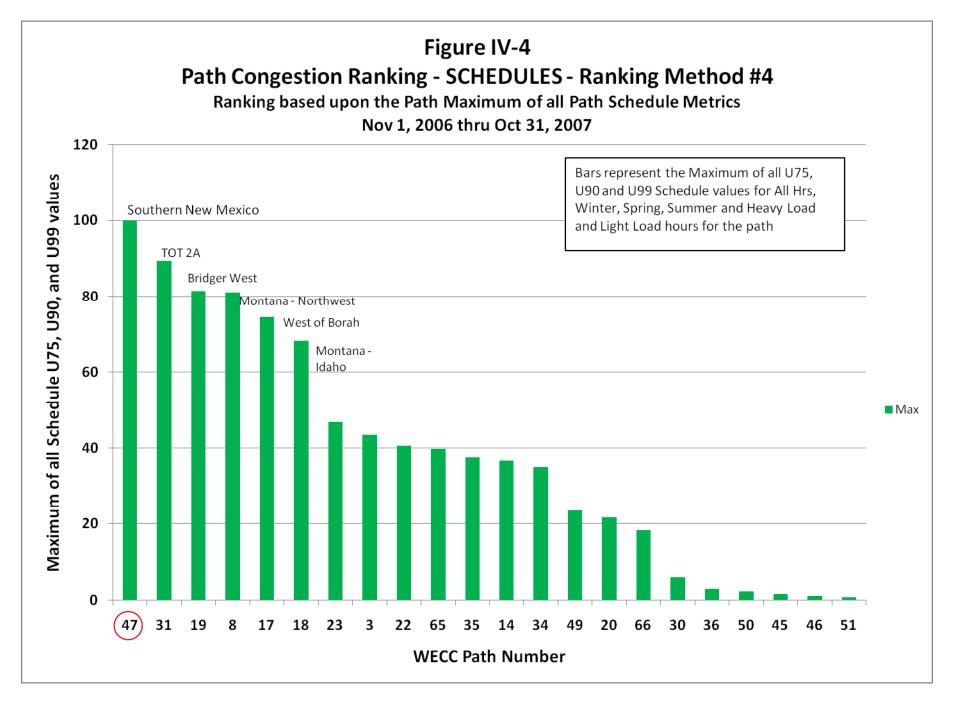
Final - 06Apr2009 Page 173 of 177



Final - 06Apr2009 Page 174 of 177



Final - 06Apr2009 Page 175 of 177



Final - 06Apr2009 Page 176 of 177